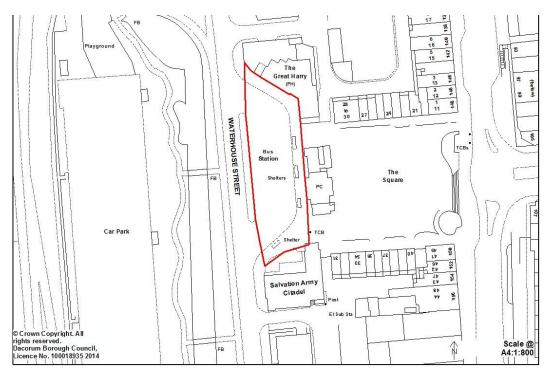
3. Enabling Convenient Access between Homes, Jobs and Facilities

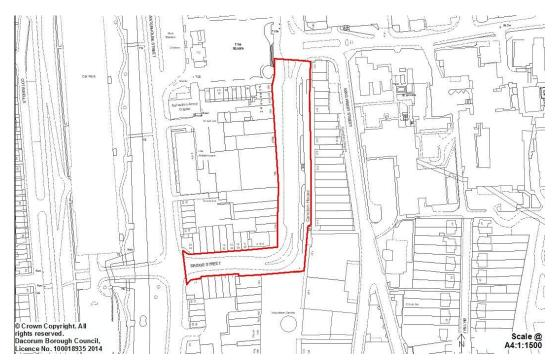
Transport Sites and Proposals

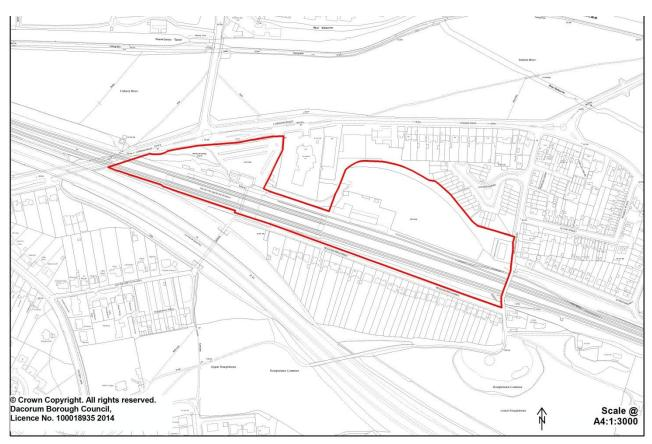
Note – The Schedule of Transport Proposals Sites and Schemes in the Local Plan 2004 will be superseded by the proposals below, with the exception of the East Hemel Hempstead AAP area.

T/1 Existing bus interchange facilities



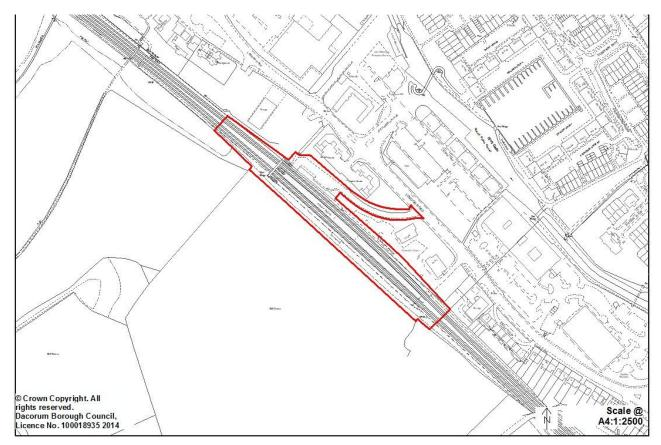
T/2 Replacement bus interchange facilities





T/3 Hemel Hempstead Railway Station

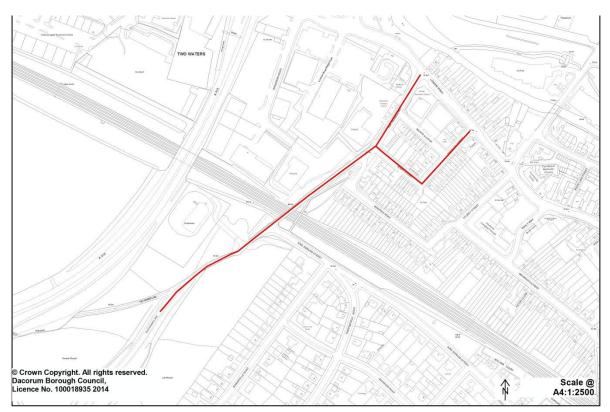
T/4 Apsley Railway Station





T/5 Bus garage, Whiteleaf Road

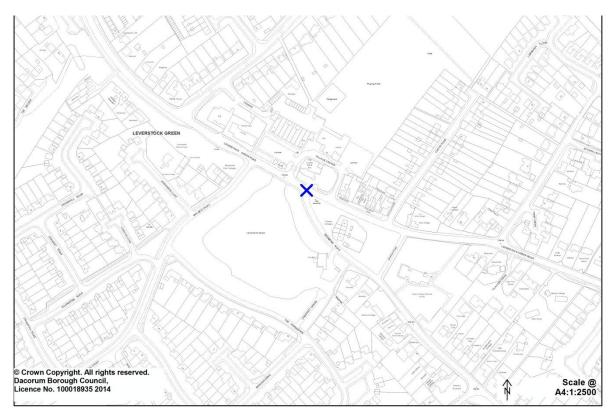
T/6 Featherbed Lane and related junctions



Crown Copyright. All rights reserved. Dacorum Browned. Licence No. 100018935 2014

T/7 B481 Redbourn Road

T/8 Junction of Bedmond Road and Leverstock Green Road

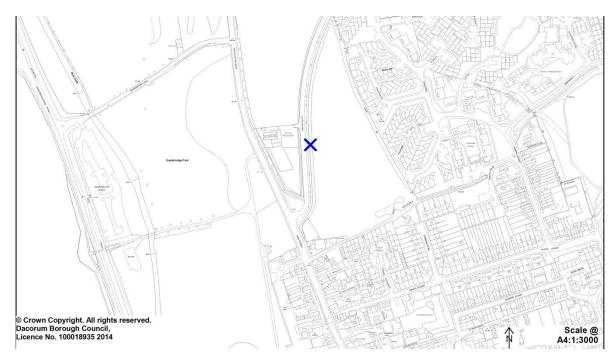


Porter Bernorm Bonger Canad.

T/9 A4146 Leighton Buzzard Road

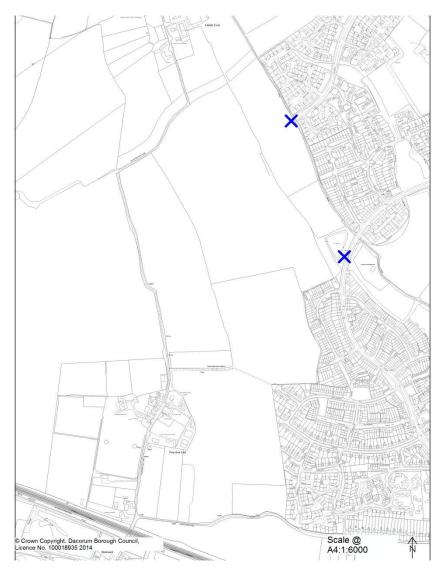
T/10 New junction and highway works associated with development at LA1

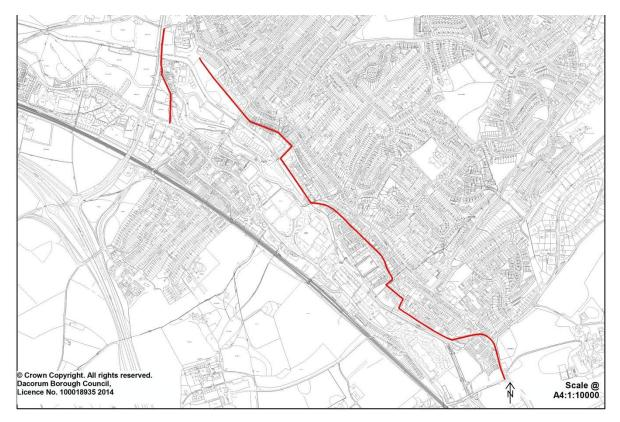




T/11 New junction and highway works associated with development at LA2

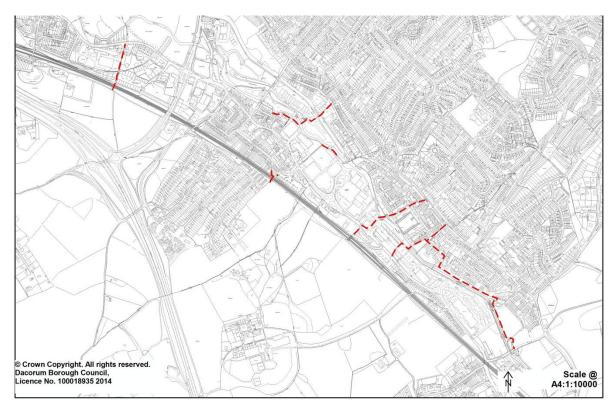
T/12 New junction and highway works associated with development at LA3

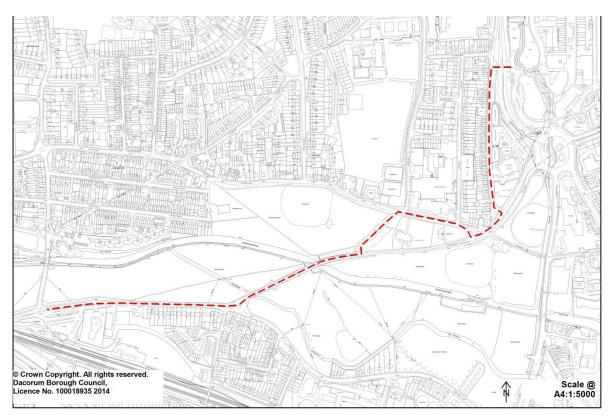




T/13 Cycle route through Two Waters, Apsley and Nash Mills

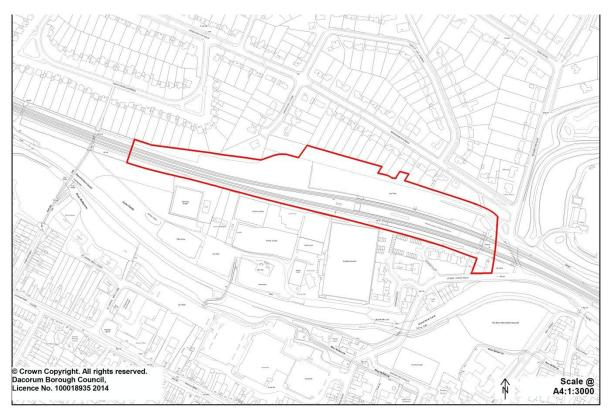
T/14 Footpath network in Two Waters and Apsley

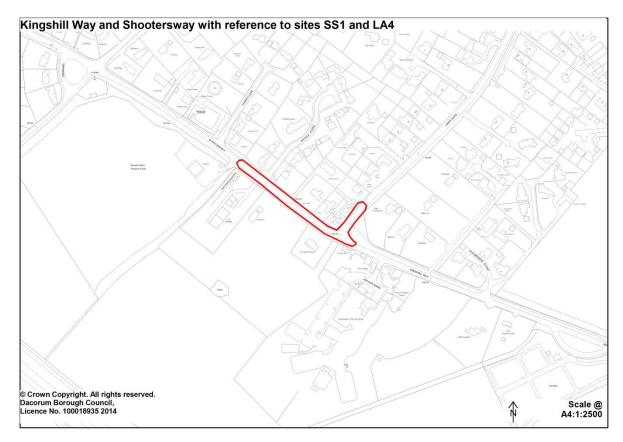




T/15 Cycle routes for London Road with Station Road

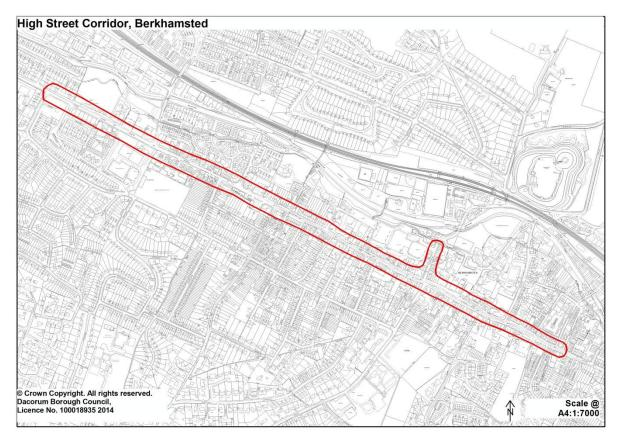
T/16 Berkhamsted Railway Station



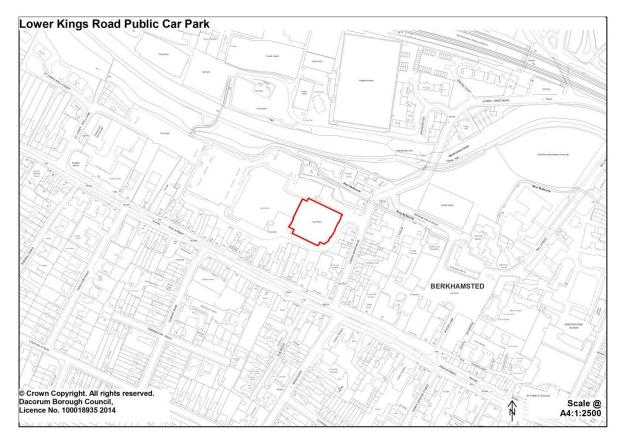


T/17 Kingshill Way and Shootersway with reference to Sites SS1 and LA4

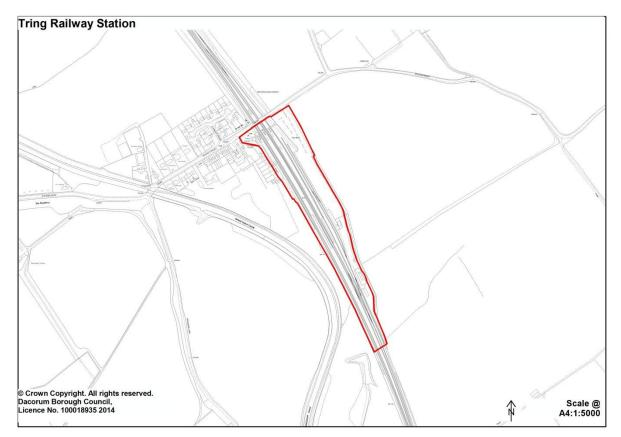
T/18 High Street Corridor, Berkhamsted

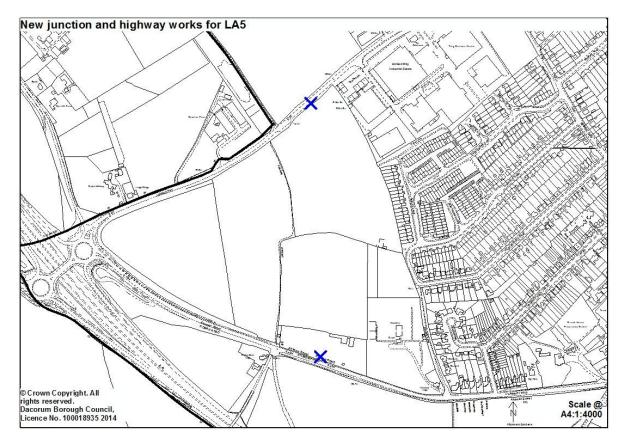


T/19 Lower Kings Road Public Car Park



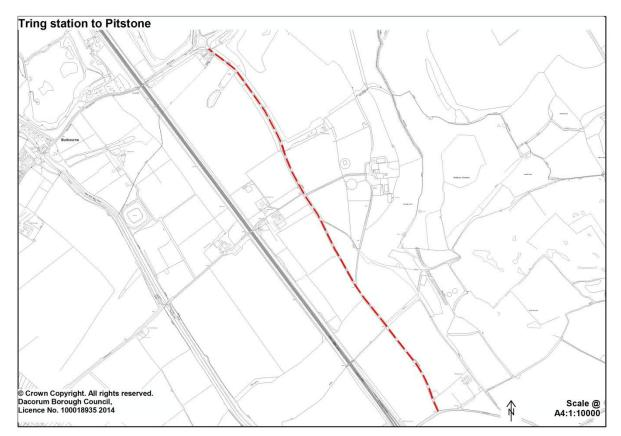
T/20 Tring Railway Station



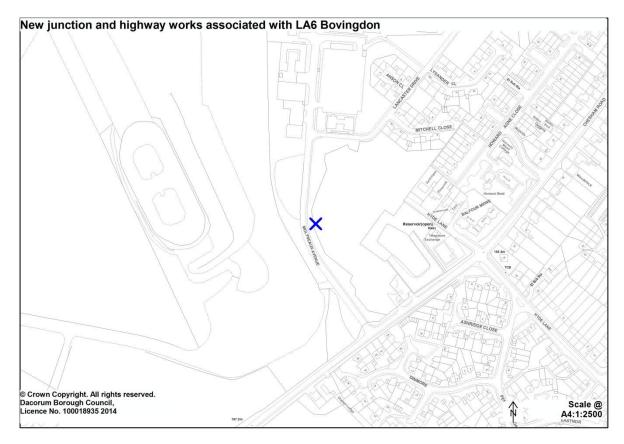


T/21 New junction and highway works associated with development at LA5

T/22 Tring Station to Pitstone



T/23 New junction and highway works associated with development at LA6



Dacorum Borough Local Plan Saved Schedule

The following proposal sites from the Dacorum Borough Local Plan 2004 that are within the boundary of the East Hemel Hempstead Area Action Plan (AAP) as defined on Figure 22 in the Core Strategy 2013 are saved. These proposal sites should be referenced with the prefix DBLP before the existing reference number. These will be reviewed as part of the forthcoming AAP and are listed for clarity:

Extracts taken from Dacorum Borough Local Plan 2004 – Schedule of								
	I Sites and Scheme Schemes and Proposal sites in relation to East Hemel							
Hempstead	Schemes and Proposal sites in relation to East Hemer							
Reference	DBLP T3							
Scheme/Location:	Improvements to A414 Maylands Avenue Roundabout,							
	Hemel Hempstead.							
Agency:	HCC							
Information and								
Requirements:	forward by developer contributions in association with majo							
	developments in Hemel Hempstead. Land outside the							
	existing highway boundary may be required.							
Progress	Slip lane scheme implemented 2001							
Reference	DBLP T4							
Scheme/Location:								
	Breakspear Way Roundabout							
Agency:	HCC/DfT							
Information and								
Requirements:	by developer contributions in association with major							
	developments in Hemel Hempstead. Land outside the							
	existing highway boundary may be required. Local Highway							
	Authority scheme to be co-ordinated with works as part of							
	Scheme T1 (M1 widening).							
Progress	Hemel Hempstead Transportation Plan							
Reference	DBLP T5							
Scheme/Location:	Widening and junction improvements on Swallowdale Lane,							
	Hemel Hempstead (from Three Cherry Trees Lane to							
-	Redbourn Road)							
Agency:	HCC							
Information and	HCC/DBC consider that the proposal should be brought							
Requirements:	forward by developer contributions in association with major							
	developments in Hemel Hempstead.							
Progress	Hemel Hempstead Transportation Plan							
Reference	DBLP T6							
Scheme/Location:	Widening and junction improvements, A4147 Redbourn Road, Hemel Hempstead (Cupid Green to Queensway)							
Agency:	HCC							
Information and	HCC/DBC consider that the proposal should be brought							
Requirements:	forward by developer contributions in association with major							
	developments in Hemel Hempstead. Landscaping required in							
	particular to screen open storage in the Swallowdale General							
	Employment Area.							
Progress	Hemel Hempstead Transportation Plan							

Reference	DBLP T7					
Scheme/Location:	Widening and junction improvements to complete North East					
	Relief Road (line of existing Three Cherry Trees/ Green Lane)					
Agency:	HCC					
Information and	HCC/DBC consider that the proposal should be brought					
Requirements:	forward by developer contributions in association with					
	development at North East Hemel Hempstead (Proposals					
	H18 and E4: see Schedules of Housing and Employment					
	Proposal Sites respectively). Potential dual carriageway line					
	to be safeguarded where appropriate. Initial single					
	carriageway route could also be completed on dualling line					
	shown in Hemel Hempstead Transportation Plan. This					
	alternative line follows Punchbowl Lane in St Albans City and					
	District. Landscaping to enhance boundary with Green Belt.					
Progress	Hemel Hempstead Transportation Plan					
Reference	DBLP T10					
Scheme/Location:	Maylands Avenue industrial area lorry park					
Agency:	Private or DBC					
Information and	Existing lorry park land to be safeguarded for this use unless					
Requirements:	a satisfactory alternative is available (see Policy 60).					
Reference	Schemes Schemes in relation to East Hemel Hempstead DBLP Tiv					
Scheme/Location:	Widening to dual carriageway of North East Relief Road,					
	Hemel Hempstead					
Agency:	HCC					
Information and	Details of scheme still to be decided. Will be a follow up to					
Requirements:	Scheme T7. Land to be reserved as part of development of					
	Proposal Site E4 (see Schedule of Employment Proposal					
	Sites).					
Progress	Hemel Hempstead Transportation Plan Unprogrammed.					
Reference	DBLP Tv					
Scheme/Location:	Hemel Hempstead Cycle Route Network (within the AAP					
	boundary)					
Agency:	HCC/DBC					
Information and	Advisory routes and junction/crossing improvements. Details					
Requirements:	to be decided.					
Progress Reference	Incremental implementation from 1996/97.					
Scheme/Location:	DBLP Tvi Homol Homostoad Podostrian Pouto Notwork (within the AAP					
	Hemel Hempstead Pedestrian Route Network (within the AAP boundary)					
Agency:	HCC/DBC					
Agency: Information and	Advisory routes and junction/crossing improvements. Details					
Requirements:	to be decided.					
Progress	Incremental implementation from 1996/97.					
Reference	DBLP Txi					
Scheme/Location:	Hemel Hempstead Park and Ride Schemes					
Agency:	HCC/DBC/Private (bus operators).					
Information and	Study carried out in 2002 to assess the potential for additional					
Requirements:	park and ride facilities identified two locations:					
	Gadebridge Park					
	Breakspear Way					
	· · · · · · · · · · · · · · · · · · ·					

Progress	The	Gadebridge	site	is	operational,	but	capable	of
	enha	ncement.						