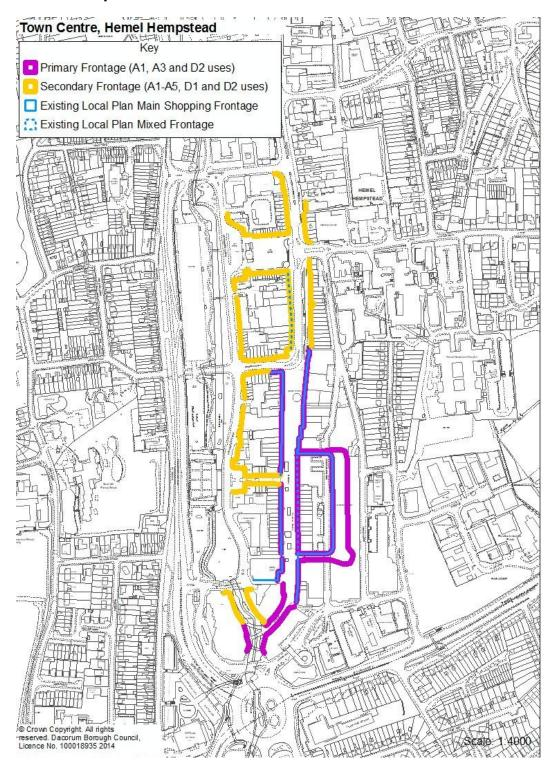
5. Supporting Retailing and Commerce

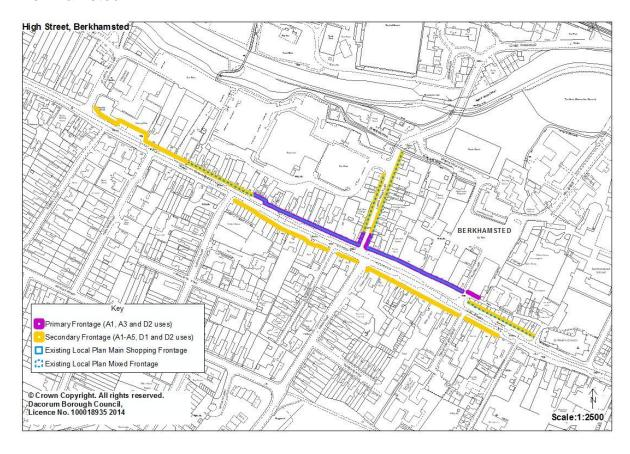
Proposed Retail Frontages

Note: "Primary Frontage" replaces previous Local Plan designation "Main Shopping Frontage". "Secondary Frontage" replaces previous Local Plan designation "Mixed Frontage".

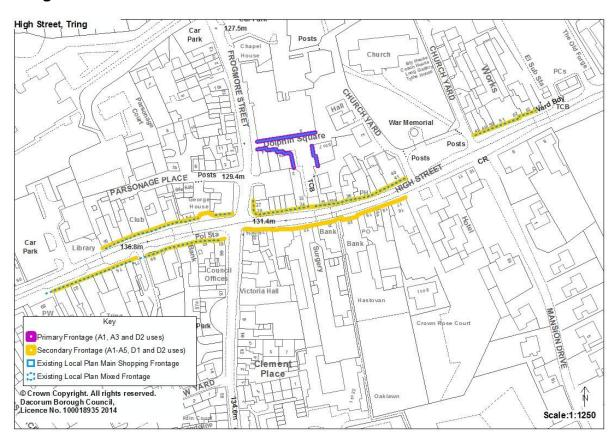
Hemel Hempstead:



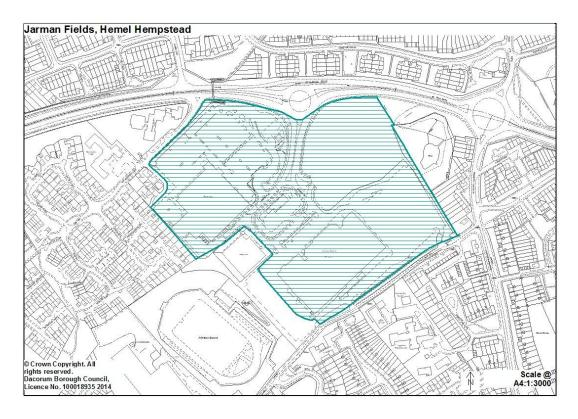
Berkhamsted:



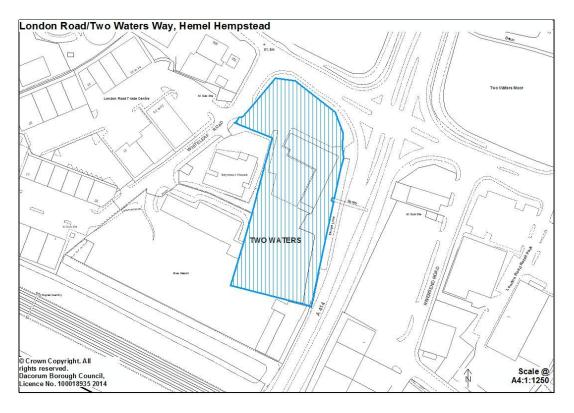
Tring:



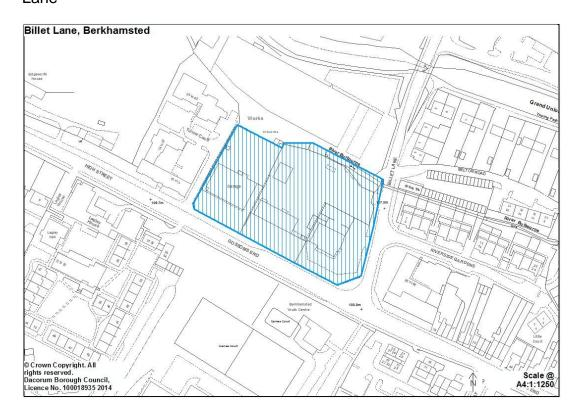
New Retail Designation: A new "Out of Centre Retail & Leisure Location" (Table 1) applies to the wider Jarman Fields area. This replaces the Local Plan designation for this area as a "Local Centre".



New Retail Designation: A new "Out of Centre Retail Location" (Table 1) applies to the wider London Road/Two Waters Way.



New Retail Designation: A new "Out of Centre Retail Location" (Table 1) for Billet Lane



Shopping Proposals

S1 Jarman Fields:



Note: also see Proposal MU/1 and MU7 for Mixed Use / Retail Proposal

Providing Homes and Community Services